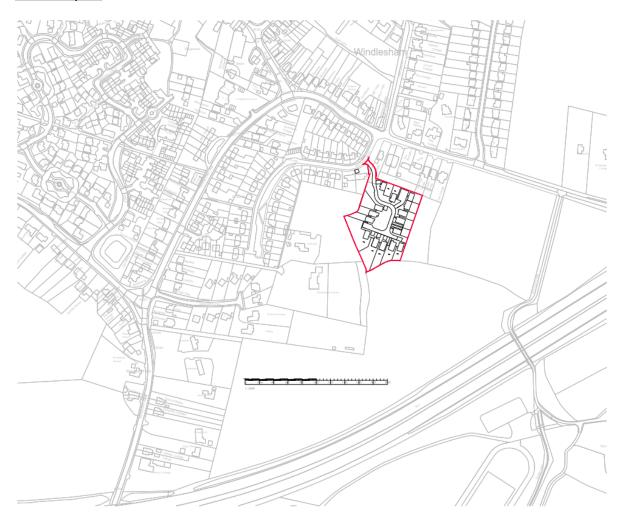
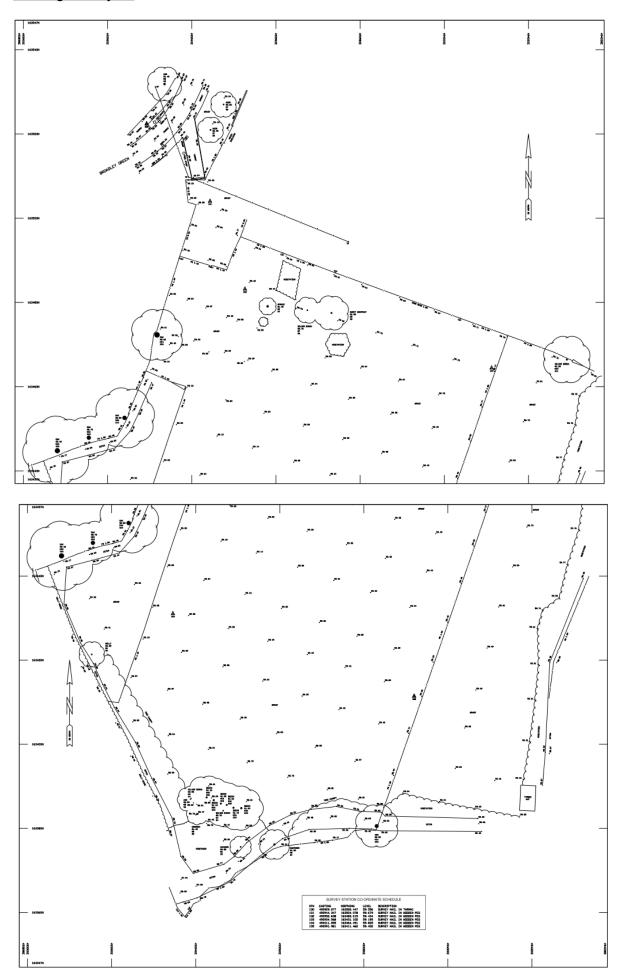
# 17/0526 – LAND SOUTH OF BEACH HOUSE, WOODLANDS LANE, WINDLESHAM, GU20 6AP

## Location plan



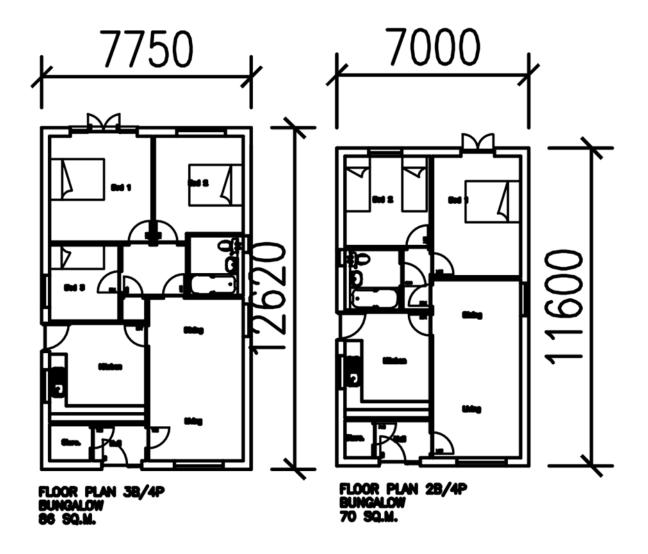
## Existing site layout



## Indicative site layout



### Indicitave floor plans



17/0526 – LAND SOUTH OF BEACH HOUSE, WOODLANDS LANE, WINDLESHAM, GU20 6AP

Site Pictures

Entrance to site



Facing north towards Woodlands Lane



 $17/0526 - \mathsf{LAND}$  SOUTH OF BEACH HOUSE, WOODLANDS LANE, WINDLESHAM, GU20 6AP

Facing northwest towards Broadley Green



Facing east

